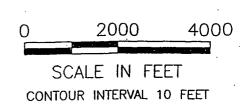


SOURCE: USGS 15 MINUTE QUADRANGLE, WEST UNION. DATED 1966.







SITE LOCATION MAP

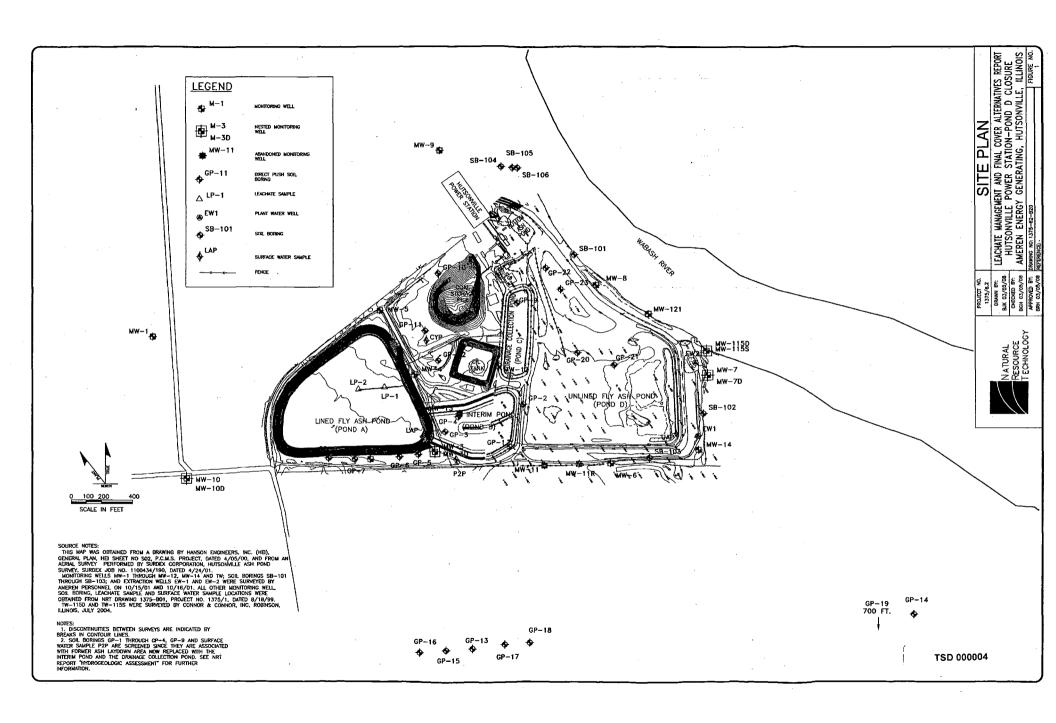
HUTSONVILLE POWER STATION AMEREN ENERGY GENERATING HUTSONVILLE, ILLINOIS


DRAWN BY: RLH 07/18/05 APP'D BY: BRH DATE: 07/18/05

PROJECT NO. 1375

DRAWING NO. 1375-A04

FIGURE NO. 1-1





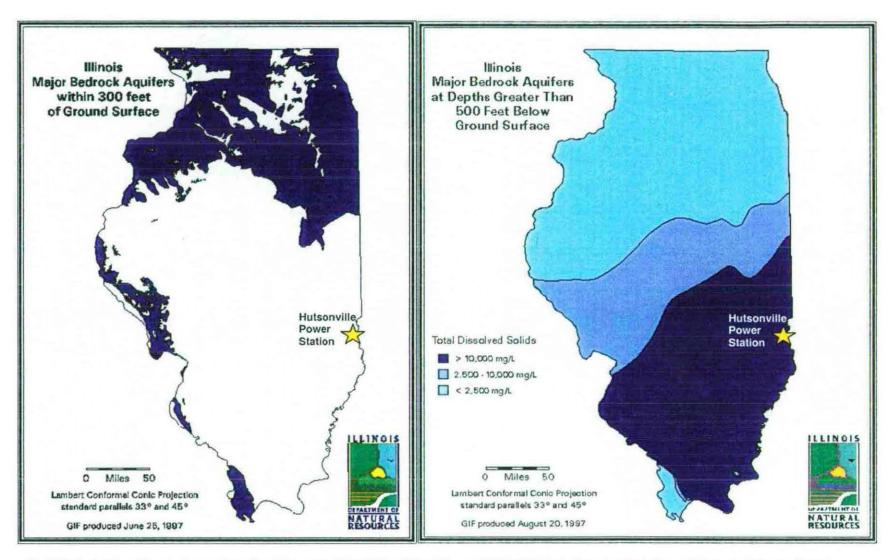


Exhibit 6. Statewide aquifer maps showing no major bedrock aquifers within 300 feet of ground surface at Hutsonville and total dissolved solids concentration greater than 10,000 mg/L in aquifers deeper than 500 feet below ground surface.

CH2\(\text{CH2